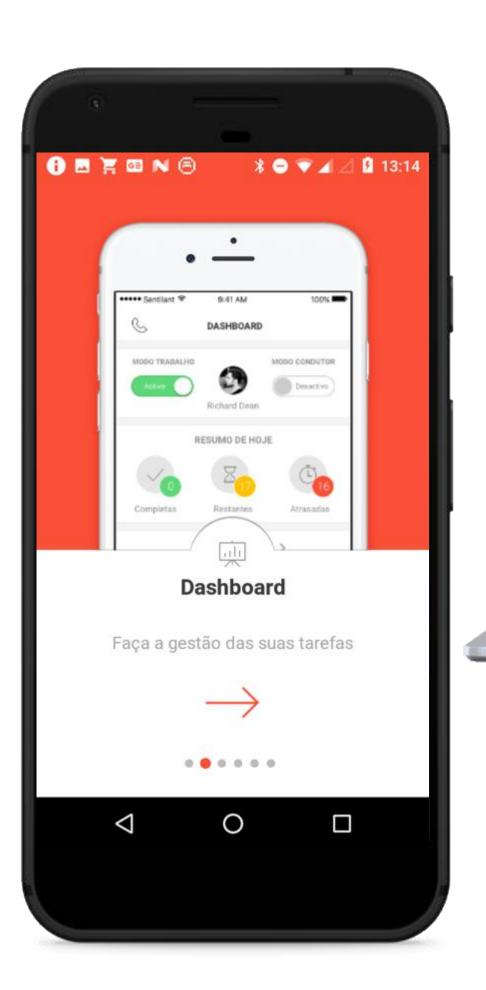
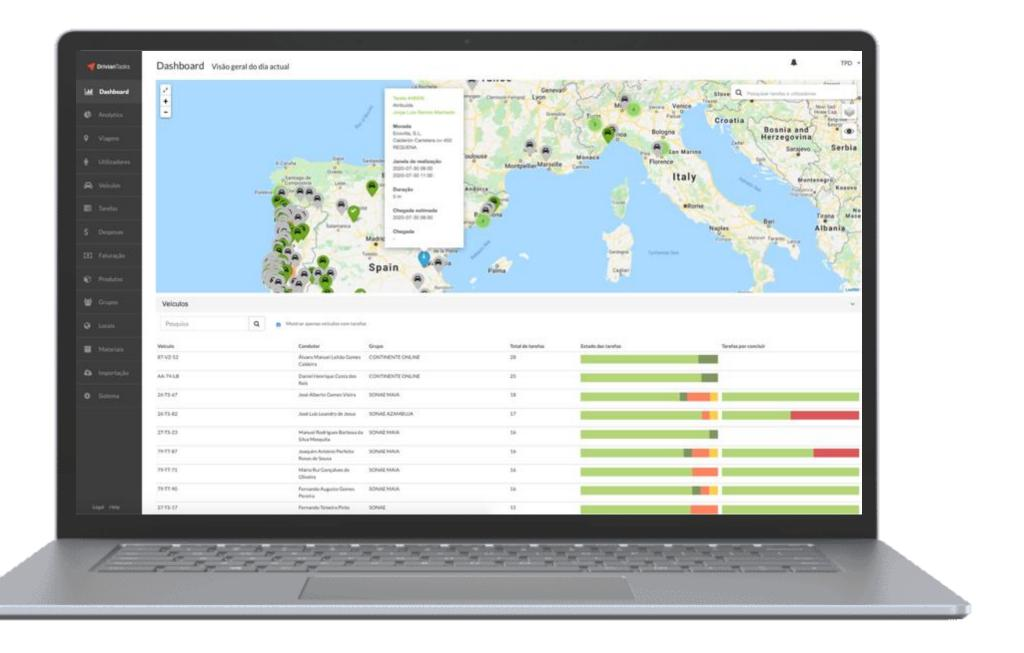


Transportation Management System

Sentilant

Drivian Tasks Sentilant







Advantages of our TMS (Transportation Management System)

Planning, execution and integrated control of transport flows, on time

Digitalization of service management and execution processes

Geolocation and recording of routes using onboard GPS or mobile app

Real-time invoicing

Automatic calculation of allowances and costs with transports

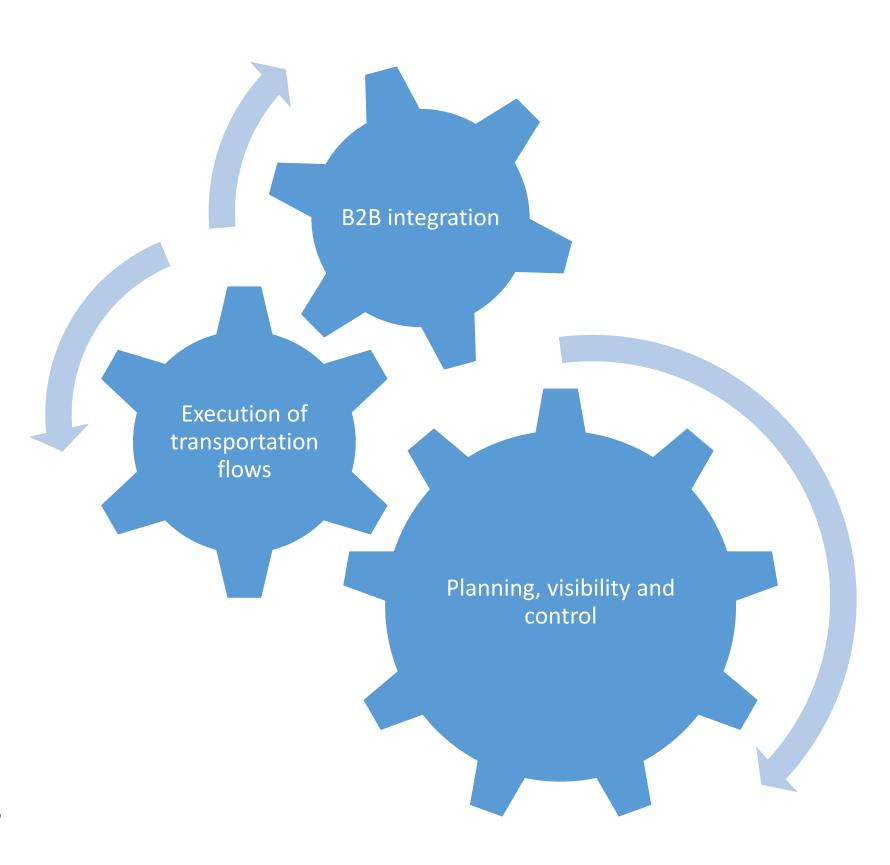
Control of task execution in the field

Optimization of routes and transport processes

Management of costs and revenues from transport operations, real time and adjusted

Integration and communication with customers, partners and subcontractors

An integrated platform, multiple application areas





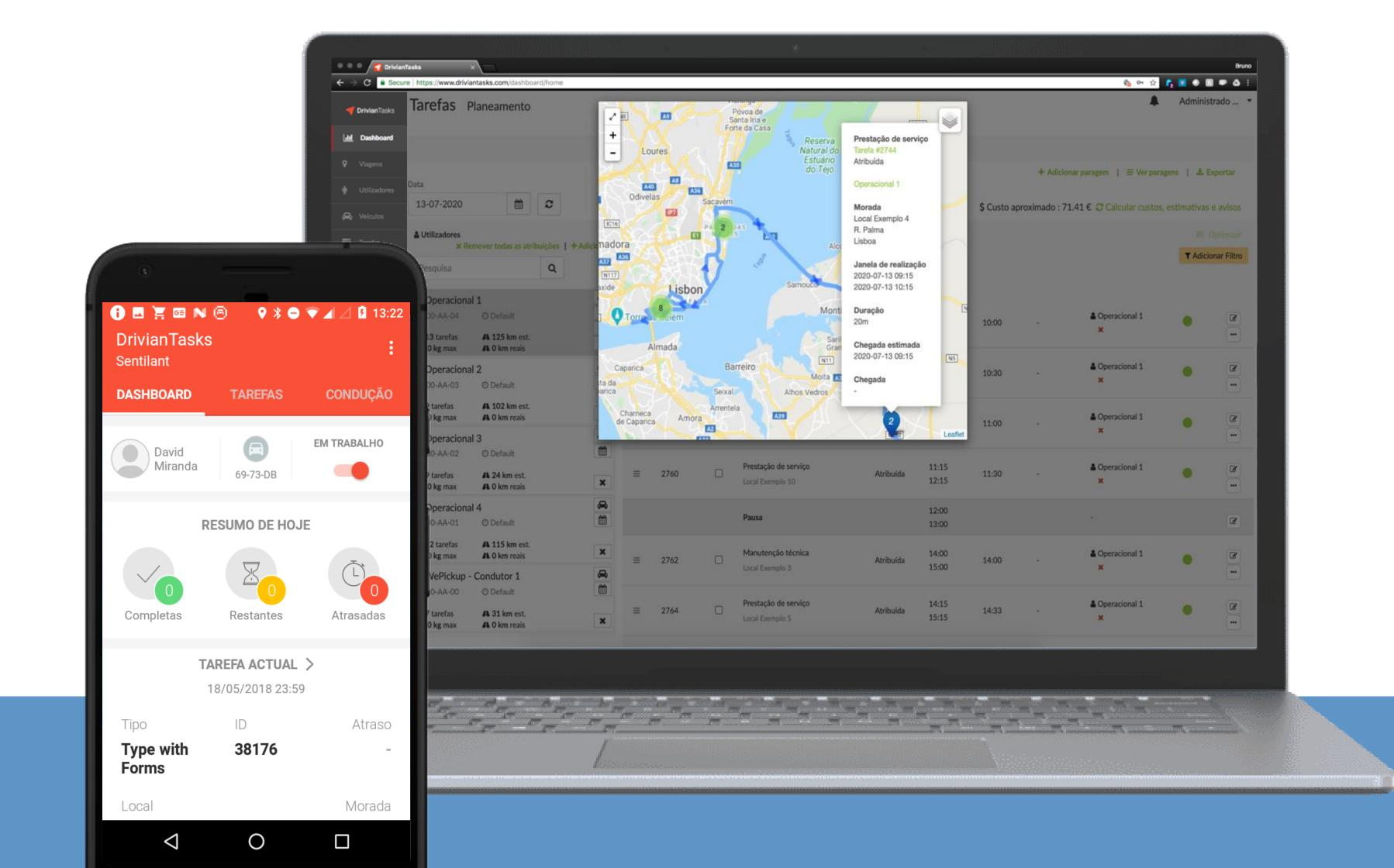
An integrated platform for transport management

A portal for planning and management, a mobile application for field operations

Completely integrable with on-board equipment, external systems, partners and customers

A SaaS solution, completely secure, robust and scalable

Flexible and adaptable to the customer's needs



Integrated Service Management, multiple areas



Consumer goods

Metallurgy and wood

Paper

Footwear and Textiles

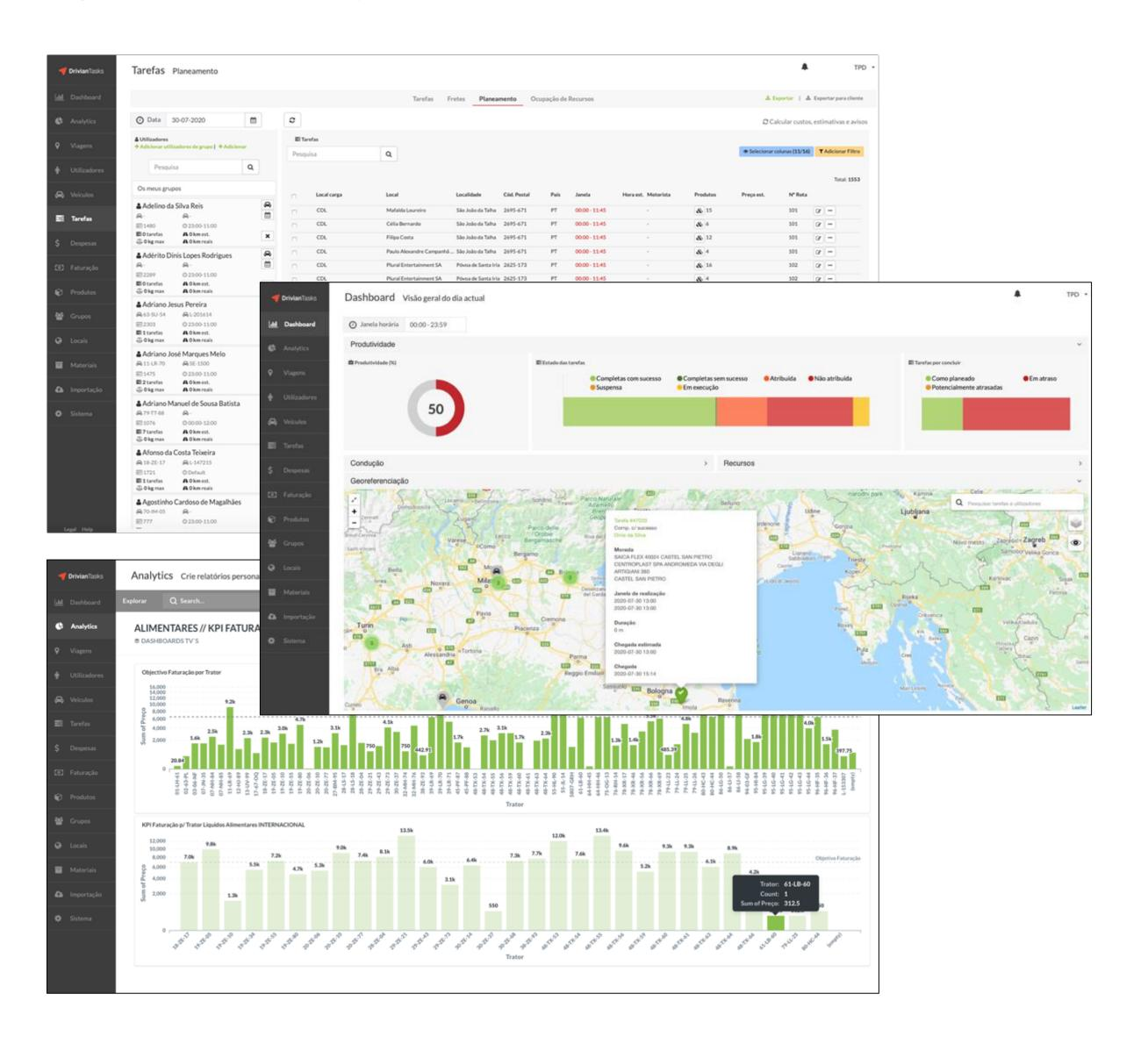
Car transportation

Technical maintenance

E-commerce

Tourism

Fuel transportation



DrivianTasks

Why invest in a Transportation Management System?

Management **Transport** ntegrated

Integrated transport service management in diverse areas

FTL, RFS, controlled temperature, maritime, distribution logistics

Promotes efficiency, reduces administrative costs

Reduces dependence on manual planning, automates billing and calculation of allowances

Optimizes transport capacity and reduces operational costs

Automatic allocation of tasks to vehicles and drivers, route optimization, subcontractors, automatic mileage (on-board GPS and mobile app)

Control your commitments with clients

Visibility and control of deviations, real time and historic KPI

Critical insights for negotiation

Historic KPI analysis, control and financial analysis

Facilitates Planning, monitors the execution of tasks






Transport services planning, corrections and adjustments in real time




Transport execution, loading and unloading tasks, navigation, georeferencing and mileage

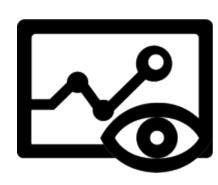




Planning, tracking and control



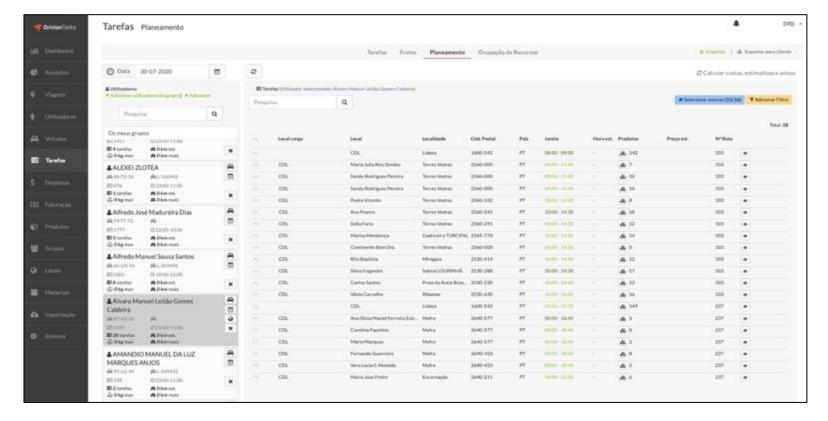
Productivity indicators, delays and delay predictions in real time



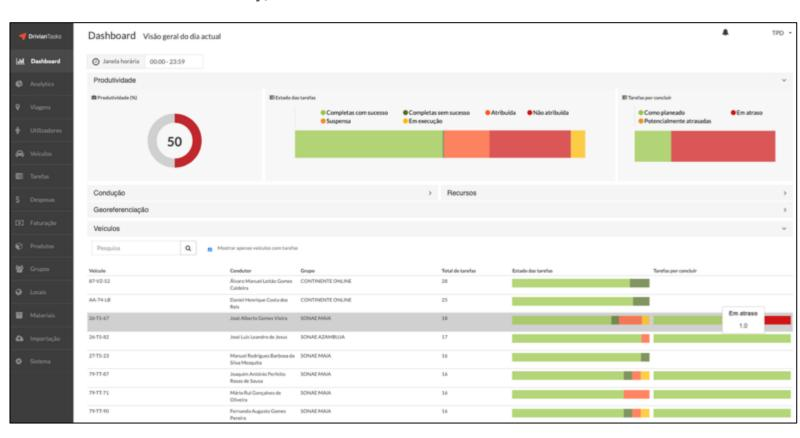
Monitoring of execution, validation of task compliance



Planning and adjustments in real-time



Productivity, indicators and services in real-time



DrivianTasks

Automatic invoicing at transport service close, automatic calculation of costs and allowances













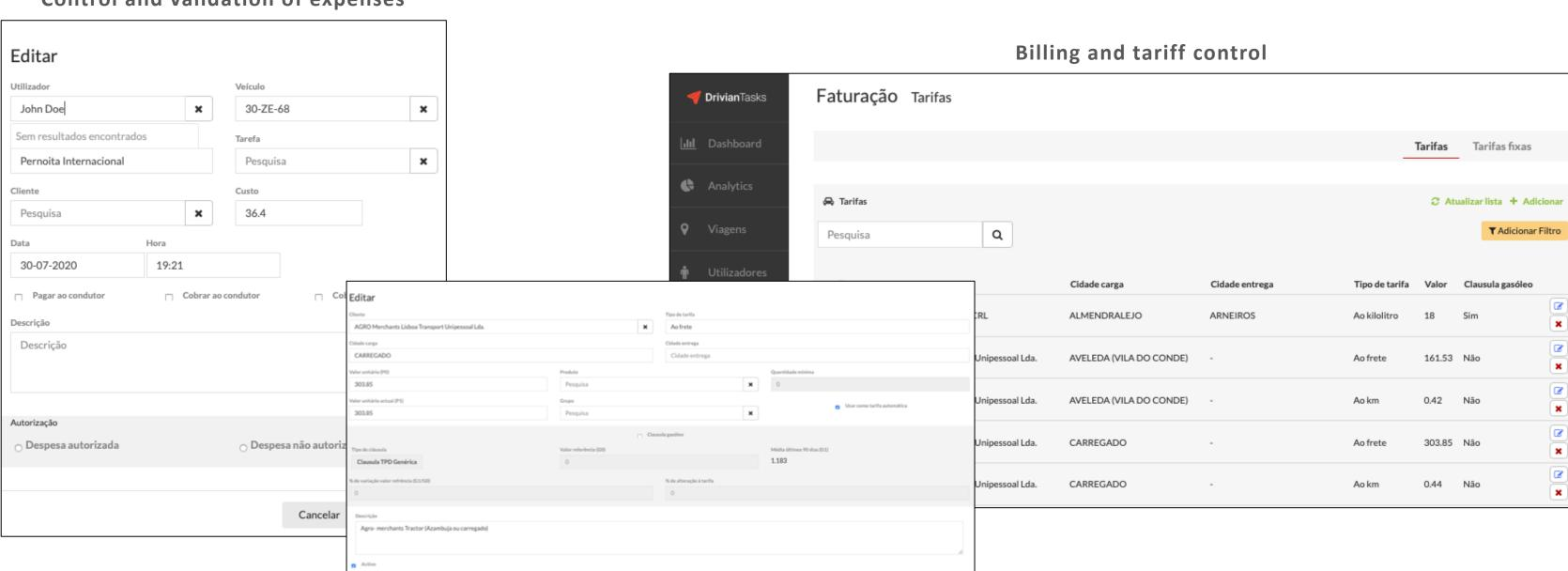
Operational execution, expenses, mileage and allowances



Expense control and processing Task management Automatic invoicing at transport service close Automatic calculation of allowances

Invoicing Payroll processing

Control and validation of expenses



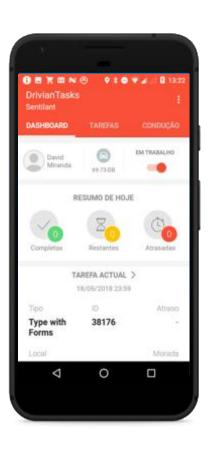
Details of the solution

Management Portal

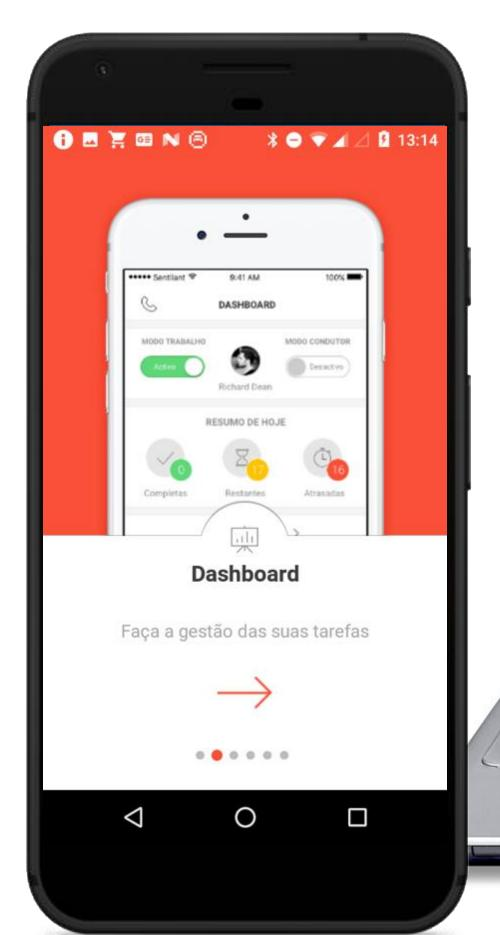
- Task and route planning, loading and unloading operations
- Construction of operational plans with optimization of routes and resources with high complexity of algorithms
- Capacity monitoring, forecasting and detection of deviations from planned tasks
- Financial management and control of tasks
- Automatic invoicing on service close
- Human resource management, automatic processing of allowances and transportation costs
- Control of working times and task execution
- Productivity management and reporting
- Business analysis and reporting
- Simplified fleet management, geolocation, economy and road safety
- Integration with embedded telemetry systems

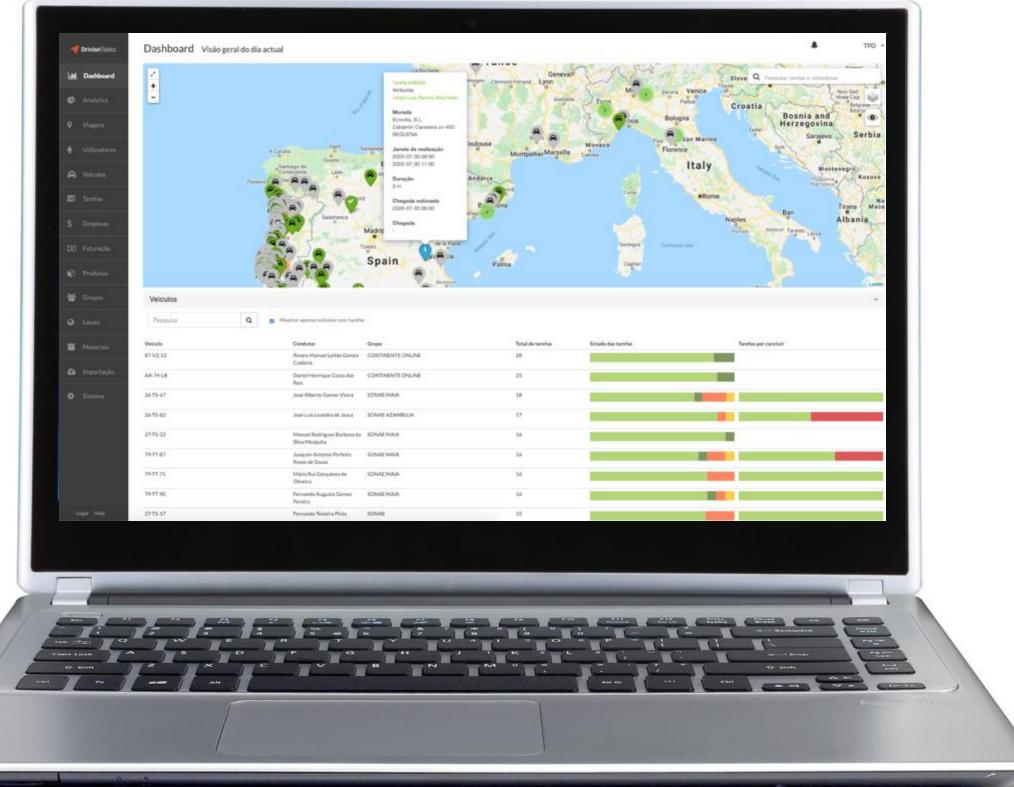
Mobile application

- Geolocation and mileage control for vehicles without an embedded telemetry system (e.g. spot market)
- Detailed task and navigation information
- Product management
- Document management
- Evidence records using mobile phone (photos, signatures, bar codes, QR codes, NFC tags)
- Correcting GPS coordinates in addresses
- Facilitated communication with the central
- Parameterizable lists and forms
- Expense recording while on the road
- Entry and exit to service
- Eco driving information and recording









Sentilant

DrivianTasks